



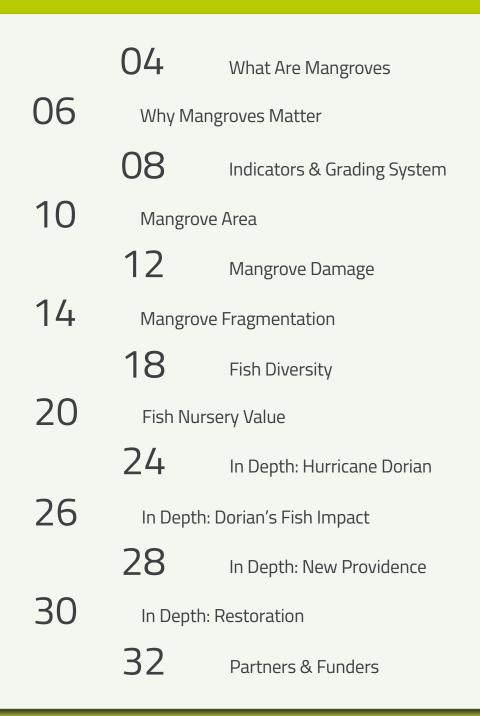
### Mangrove Report Card for The Bahamas

#### 2022 Edition

The country's first-of-its-kind assessment on the health and function of mangrove ecosystems.



### Contents



Today's science for tomorrow's oceans.

### **Executive Summary**

Dr. Craig Dalgren, Executive Director of the Perry Institute for Marine Science

Mangroves play critical roles in The Bahamas from both has been limited, except for major hurricane impacts, ecological and economic perspectives. Ecosystem services particularly that of Dorian which killed huge mangrove of Bahamian mangroves, including serving as a nursery for areas on Grand Bahama and Abaco. Coastal development fishery species, protection against flooding and coastal has also led to the fragmentation of mangrove creek erosion, and sequestering carbon have been valued at systems throughout The Bahamas. Major impacts of this up to \$3.2 million per mi<sup>2</sup> per year. Although there is no fragmentation have been documented in some places, but standardized and consistent mangrove monitoring program most areas require further study to determine how the in The Bahamas, studies by the Perry Institute for Marine value of mangroves has been affected. Finally, in-water surveys of mangroves around The Bahamas shows there Science (PIMS) over the past 20 years provide important information on the value of Bahamian mangrove systems is both natural variability and anthropogenic influence across several key indicators. In this report we summarize on the biodiversity of fish in mangroves and the value of what is known about the status of mangroves and their mangroves for supporting key fishery species. ecological integrity in The Bahamas.

In summary, mangroves throughout The Bahamas The Bahamas contains some of the largest mangrove areas **remain stable** and are generally productive, but they in the insular Caribbean with approximately 612,000 acres face significant threats in many places. Losses due to of mangroves - most of which are on Andros. Many of these hurricanes and coastal development have had major mangroves, however, are naturally sparsely distributed impacts locally on some islands. Fortunately, mangrove dwarf mangroves (less than 3 ft in height) that provide protection and restoration can promote recovery of less value for biodiversity, fisheries, carbon sequestration mangroves following impacts and increase the value of and shoreline protection than taller mangroves. There has mangroves for supporting biodiversity and providing been mangrove loss on highly developed islands like New valuable ecosystem services. Providence since the 1950s, but recent loss of mangroves





All three mangrove species are protected within The Bahamas



# What Are Mangroves?

Mangroves are highly productive and valuable ecosystems that grow throughout the tropics around the globe.

They are **uniquely adapted to** tolerate saltwater, and thus can occupy spaces – on shorelines and tidal flats, along creeks, and in salt ponds – that no other trees can. There are actually three species of mangrove trees in The Bahamas: red mangroves (*Rhizophora mangle*), black mangroves (Avicennia *germinans*), and white mangroves (Laguncularia racemosa). Shallow limestone banks and low-lying islands in the The Bahamas provide a massive amount of suitable habitat for mangroves. With very little freshwater runoff, however, Bahamian mangroves have been forced to adapt to life in saltier water. While this makes mangroves of The Bahamas shorter than those in other parts of the world, they still support an abundance of life and provide valuable ecosystem services.

Red mangroves are the most recognizable species due to their prop roots that sprout out from the trunk, arcing into the water to stabilize the trees. This enables the trees to grow in deeper water and further into the ocean than the other mangrove species and to grow taller, up to 30 feet in The Bahamas. Black mangroves generally live in slightly shallower water than red mangroves. They have special roots that act like snorkels, called pneumatophores, that absorb oxygen above the high tide line. White mangroves grow further away from the water than the other two species, usually above the high tide line. All three species have special salt-excreting glands on their leaves that allow them to tolerate saltwater. In this report, "mangroves" refer to all these species together, and the forests, scrublands, and sparsely-populated tidal flats they live in.




Visit a mangrove creek and educate yourself about these important Bahamian ecosystems





Tidal flats in The Bahamas are extensive and are often exclusively colonized by mangrove trees









# Why Mangroves Matter



Mangroves remove CO<sup>2</sup> from the air and bury it in sediments via their roots to reduce climate change

The fish that we eat - like snappers, grunts and groupers

> - depend on mangrove nurseries

Mangrove trees occupy a unique position along relatively sheltered shorelines where the land meets the sea, allowing them to serve an important ecological role to animals both marine and terrestrial and to provide valuable ecosystem services to people living on the coast - valued at up to \$3.2 million per mi<sup>2</sup> per year!

Along the water's edge, red mangrove roots provide **shelter for the young** of many fish and invertebrate species that live on coral reefs as adults. Similarly the branches of mangroves provide a **rookery for birds** away from land based predators. Because many of the fish and invertebrates living in mangroves as juveniles are the ones that we eat – like snappers, grunts, groupers and crawfish – mangroves are vital to support healthy fisheries. Mangroves are an important line of defense against coastal erosion from waves and storms, absorbing destructive energy and keeping shorelines from eroding and

even building or fortifying shorelines as they grow. Mangroves are also among the most productive systems on the planet in terms of the amount of CO<sub>2</sub> they can absorb from the atmosphere and bury in sediments, providing a critical buffer against greenhouse gas emissions and climate change. But mangroves are also under threat. Coastal development and other human impacts have caused mangroves to decline in The Bahamas. Similarly, increasingly severe hurricanes have killed mangroves in parts of The Bahamas. In this report card we examine the health of our Bahamian mangroves.



**Support** biodiversity above and below

Protect homes and infrastructure surges

0





## Indicators, grading & sites

There are many measures of mangrove health that can inform us about their conditions, the diversity of life they support, and the ecosystem services they provide.

A comprehensive assessment and monitoring program should examine each of these components to determine natural variability and how human impacts have affected mangroves. Unfortunately, such a program in The Bahamas has not yet been realized. Over the past 20 years, however, the **Perry Institute for Marine Science** and its partners

have conducted numerous mangrove assessments - enough to establish a baseline for the condition of the country's mangrove ecosystems. For this initial report card, we selected five health indicators, and developed indices to give a broad overview of the status of mangroves in The Bahamas.

#### The first three indicators are satellite-based indices of condition:



1. Mangrove Area

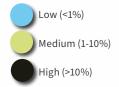
We combined existing mangrove area maps and high-resolution multispectral satellite imagery to assess the area and productivity of mangroves in each island. We classified mangroves into three categories based on their size and density caused by natural variability in growth form. Each of these categories plays a unique role in supporting biodiversity and providing ecosystem services.

Dwarf trees: height is <3 ft Scrub: height from 3 to 7 ft all: height is >7 ft



#### 2. Mangrove Damage

This index examines the extent of damage and loss of foliage over the past 6 years of available data. It compares satellite-derived estimates of productivity in mangrove areas in 2016 and 2022 to show damage down to a resolution of 4 meters. This damage may be due to natural disasters like hurricanes, direct human impact, disease, or other threats.





#### 3. Mangrove fragmentation

Mangrove systems may be compromised when they are divided by coastal development and human infrastructure. This index examines the extent that coastal infrastructure intersects mangrove creek systems and how natural hydrology may be affected. In many cases, data exists on the type of blockage and how it appears to affect flow, but we also highlight areas where more data is needed.



throughout The Bahamas:



#### 4. Fish **Diversity Index**

Mangroves may naturally vary in the diversity of life that they support or they may be impacted by various human threats. Here we examine the number of species observed in mangroves (per 100 m<sup>2</sup> transect) from in water assessments of mangrove fish populations.



Each of these indices provides a stand-alone grade of mangroves throughout The Bahamas. We hope to continue to monitor these indices and add additional indices as mangrove restoration and monitoring becomes more deliberate and less ad hoc in The Bahamas.





Click here to find supplementary information related to this report or visit our website at PerryInstitute.org/mangroves



#### The last two indicators are from in-water assessments of over 265 mangrove systems



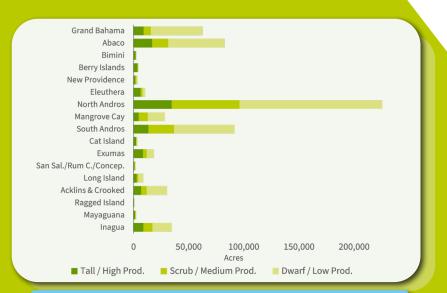
5. Fish Nursery Index

One of the key ecosystem services provided by mangroves is their role as a nursery for fish species that are important for fisheries or for the health of coral reef ecosystems. Here, we examine the density (no. per 100 m<sup>2</sup>) of fish belonging to key species including snappers, grunts, groupers, parrotfish and barracuda.

> Low (0 individuals) Medium (1-50 individuals) High (51-100 individuals) Very High (>100 individuals)

## Mangrove area

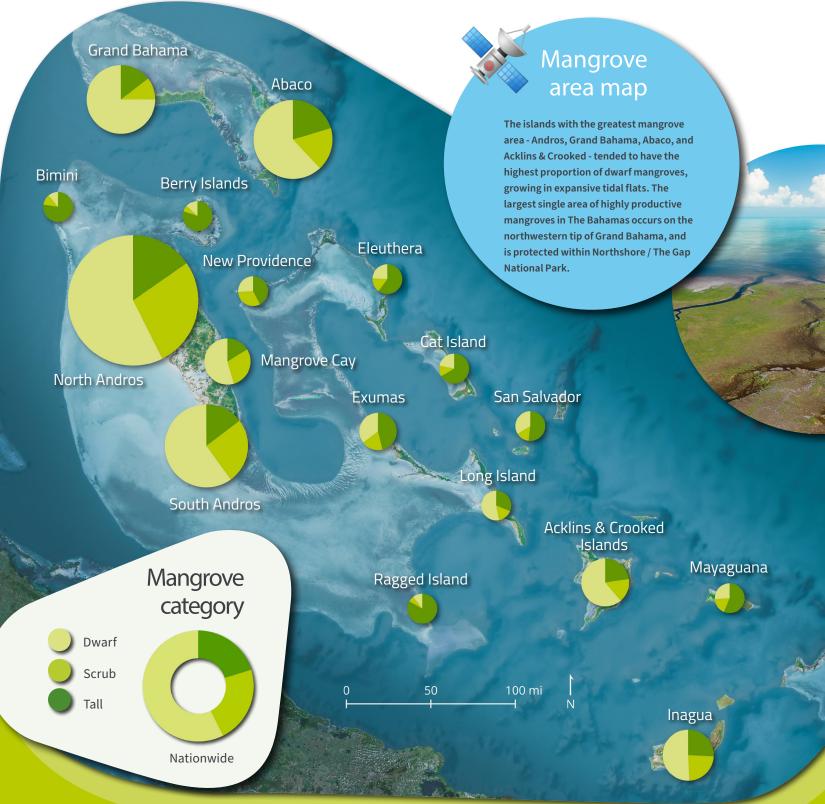
The Bahamas is home to vast mangrove ecosystems, harboring the second largest mangrove area in the insular Caribbean region behind Cuba.



The amount of mangrove area varies among islands and the productivity and the ecosystem services they provide also varies considerably. Mangroves are most common on the leeward side of islands where they are sheltered from waves, but are limited to the fringes of creeks and protected sounds on the windward side of islands. Over **57% of mangroves** in The Bahamas are considered dwarf mangroves that only reach 3 feet in height. Their growth is stunted because of the conditions in which they live, including high salinity environments with little

freshwater input and a rocky ground with little soil for roots to penetrate. These dwarf mangroves can serve as important areas for carbon sequestration and are great habitat for some fish species like mojarras (shad), and even juvenile bonefish, but they are **less productive** nursery areas for many fish and do not sequester as much carbon as taller mangroves that grow in more favorable conditions. With this index, we map out which islands have the most mangrove area and classify those mangroves based on their natural productivity.

Andros harbors the greatest area of mangroves in The Bahamas, with 56% of the country's total acreage.





DWARF TREES are less productive compared to scrub and tall mangroves, reaching heights no taller than 3 FEET



# Mangrove damage

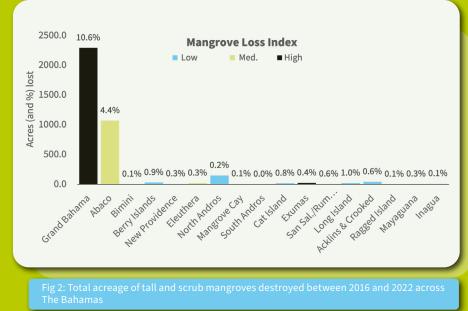


Over the past six years, nearly 90% of the productive mangroves lost in The Bahamas were a direct result of Hurricane Dorian

TAKE ACTION: Report damaged areas to info@perryinstitute.org Bahamian mangroves have been affected by a variety of threats that have damaged or killed plants or even destroyed the ecosystems entirely.

Over the past century, removal of mangroves by humans and conversion of mangroves into marinas, residential areas and other coastal development has been a large source of mangrove loss (see New Providence case study on page 22). Over the past decade, however, mangroves have been relatively stable and loss has been minimal, except in areas where major hurricanes have made landfall. In 2019 Hurricane Dorian had a major impact on mangroves across large

areas of Abaco and Grand Bahama. In 2017, Hurricane Irma had an impact in the southern Bahamas, particularly for Acklins and Crooked Island, and Hurricane Matthew had an impact on mangroves on Andros in 2016. Here we identify areas where there has been substantial loss or damage to mangroves from 2016 through 2022. In some cases natural recovery has occurred and continues, but in others restoration may be needed to "jump start" the recovery process.



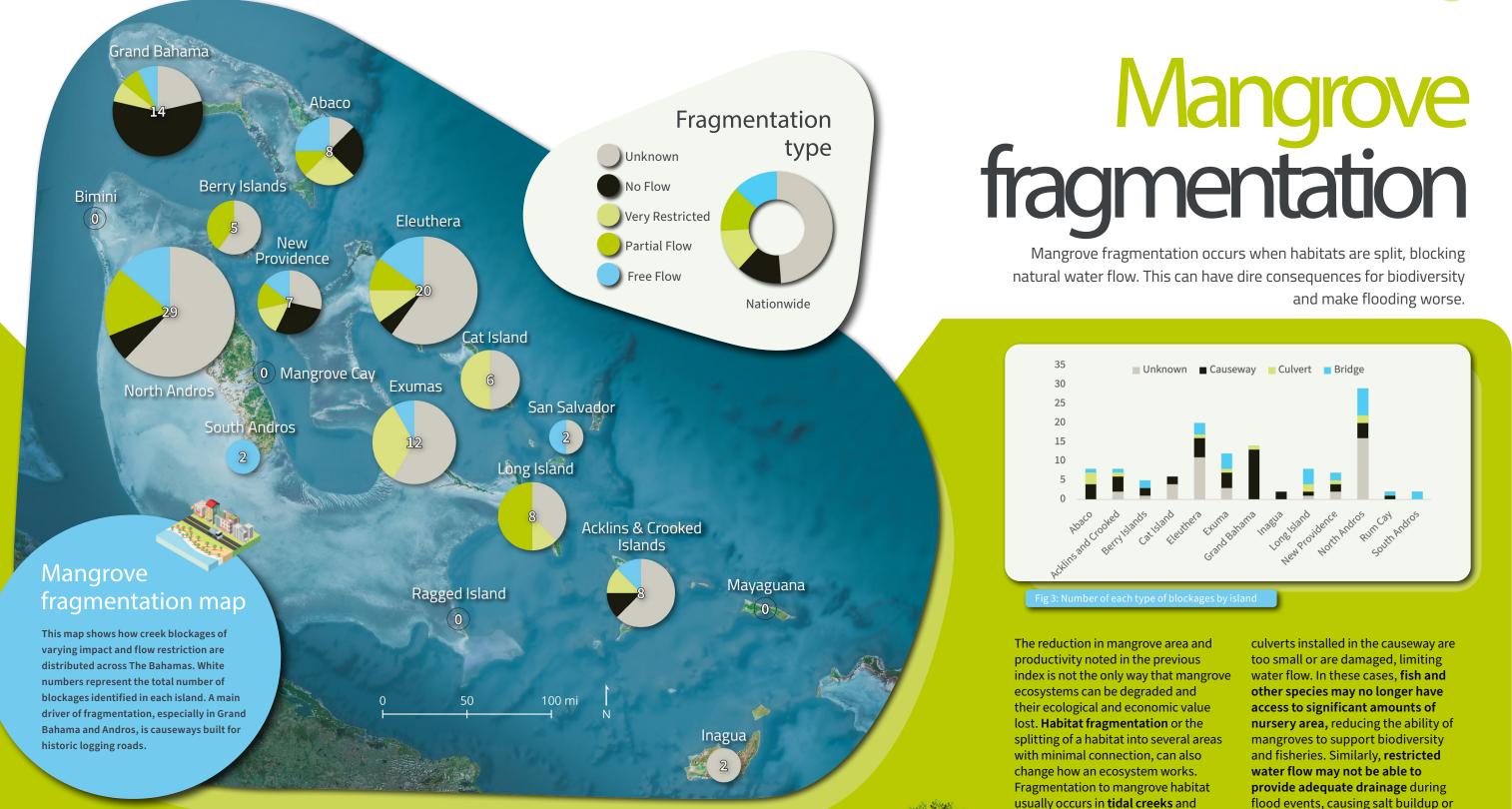
In many cases, mangroves can recover naturally, but other areas that are too heavily damaged need





#### Threats to Bahamian mangroves:

- 1. Coastal Development 2. Pollution
- 3. Storm Damage
- 4. Overfishing
- 5. Diseases





CAUSEWAYS are the most common blockage and have the greatest impact on disrupting water flow & ecological function

Creeks with blocked water flow in The Bahamas have lower fish species richness & reduced populations of many key species throughout the creek, not just the blocked area



comes in the form of **flow blockage** due to a causeway that cuts off one part of a creek from another. Sometimes,

flood events, causing salt buildup or increased flooding that kills native plants and potentially puts lives and property at greater risk during storms.

#### A bird's eye view

The color of the water on the two sides of the Gap Creek causeway illustrates the devastating impacts of creek fragmentation and flow blockage. This site is one of more than 50 across the Little Bahama Bank that we have surveyed in the aftermath of Hurricane Dorian using our advanced multispectral imaging drone to map patterns of mangrove health. To date, we've **mapped more than 20,000 acres** in The Bahamas with this system, providing a centimeter-level look at mangrove condition and how it is changing over time.

Gap Creek

Gap Creek



freely, providing great habitat

Multispectral imaging allows us to see beyond the visual spectrum of light and detect invisible changes in plant health and water quality

## Fish diversity

Fish species richness is used as a proxy for the diversity of life living in Bahamian mangrove systems.

Diversity, or fish species richness, naturally varies based on the quality of mangroves as fish habitat, but can also vary due to human impacts or the effects of natural disasters. Overall, mangroves in The Bahamas had a fish diversity score of Medium (mean of 1.9 species per transect per site), but individual sites varied with 42% of sites having a score of High or Very High.

Sixty-seven percent of mangrove sites within the Berry Islands received a score of Very High with an overall island score of Very High. Fish communities in Grand Bahama, Eleuthera and the Exumas were also diverse and ranked as High overall.

Conversely, many mangroves (58%) around the Westside of Andros had Low fish diversity scores. This is likely the natural state of mangroves there and not a result of human impacts as human presence there is low. Rather, the mangroves in this area are not located in close proximity to coral **reefs,** where they may receive larvae from a diverse range of species. Instead they are dominated by snappers (particularly gray snappers, which may live in mangroves their whole lives) and lack many of the fish that live on reefs as adults. In contrast, on the east side of Andros, two thirds of sites had scores of Medium or higher, and included parrotfish and other species.



#### Fish diversity

was higher in mangroves that were in close proximity to coral reefs

Mangroves in Westside National Park scored



Groupers were only observed in 5% of

mangroves. Mangroves in Savannah Sound, Eleuthera

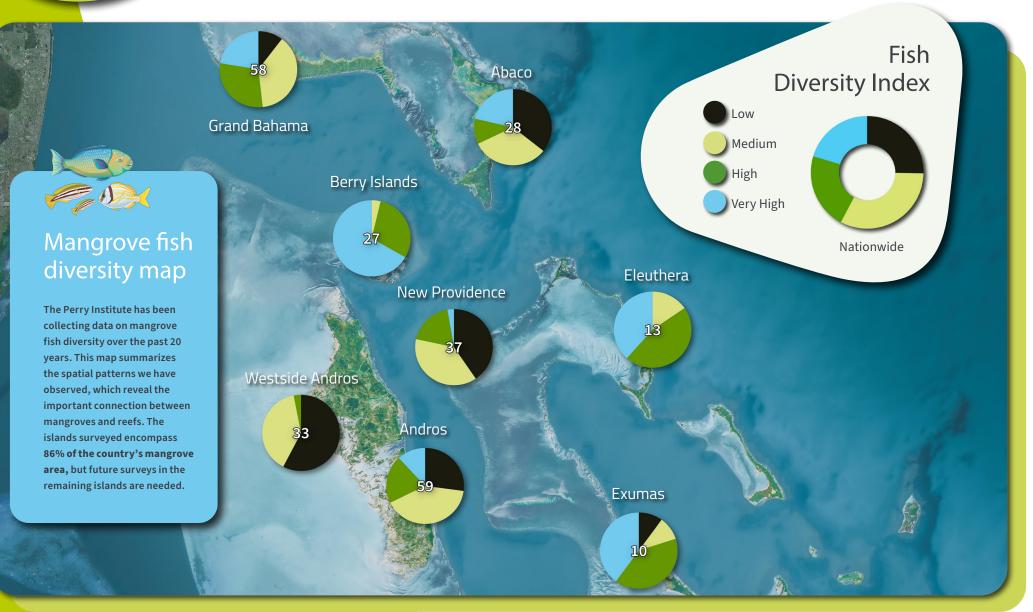
& Exuma harboured the

greatest densities of juvenile groupers

#### Queen conch were most abundant in the Exumas

Queen conch fisheries generate more than \$7 million annually for the Bahamian economy

The spiny lobster fishery is a cornerstone of the Bahamian economy, employing about 9,000 fishers in the country.







#### Spiny lobster were most abundant in Grand Bahama

#### Diadema were only found in the Berry Islands & Abaco

*Diadema antillarum*, or long-spined black sea urchins, are key grazers that prevent algae overgrowth on coral reefs.

#### 42 % OF SITES HAD A SPECIES RICHNESS SCORE OF HIGH OR VERY HIGH

Fish nursery value

Mangroves are nursery grounds for key reef species. They provide an essential habitat for many marine species including ecologically and commercially valuable fish like parrotfish, barracudas, groupers, snappers and grunts.

Fish spend the early stages of life within the safety of the mangrove roots before making their way out into the open ocean as adults. The overall fish nursery index rating for Bahamian mangroves was High, with 42% of sites rated as Medium and 46% as High or Very High. **Only** 9% of mangrove sites were rated as Low. Eleuthera (Savannah Sound), Grand Bahama and the Westside of Andros had mangrove sites with some of the highest nursery index scores.

These patterns appear to be driven by grunts and snappers, which were common throughout The Bahamas. The highest densities of snappers and grunts were from the Westside of Andros and Savannah Sound,

Eleuthera, respectively. Savannah Sound also had the highest density of groupers, barracudas and parrotfish. Conversely, mangroves around New Providence had the lowest densities of grunts, snappers and parrotfish, which is likely **due** to poor water quality, habitat degraded by coastal development and limited connectivity between mangroves and reefs.

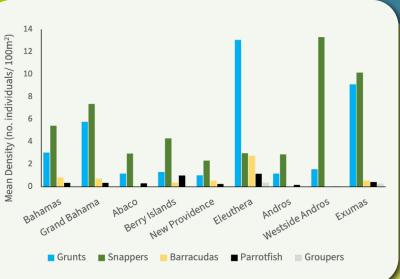
> The mean density of parrotfish within mangroves was 14 fish per acre



TAKE ACTION: areas as dump sites

Dispose of waste properly and please DO NOT use mangrove







#### Fish density in Bahamian mangroves

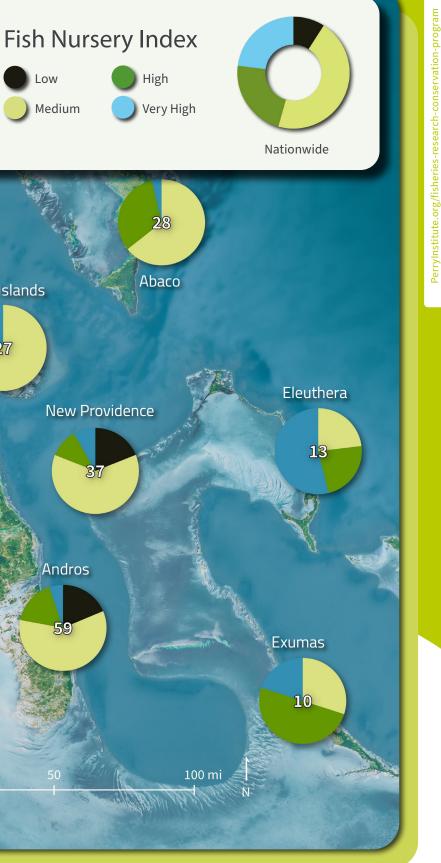
The charts show fish density within mangroves for each island surveyed. Eleuthera (Savannah Sound), Westside Andros, Grand Bahama and Exuma had the highest densities, making them important nursery habitats.

Grand Bahama

Berry Islands

Westside Andros





### A fish-eye view 🕡



In-water surveys at more than **250 sites** allow us to see exactly what is going on in the underwater world of mangrove creek systems. That's more than **15 miles** of transect surveys! Paired with our drone and satellite-based survey methods, we get a much more holistic picture of ecosystem health and function - from a single plant up to an entire island.



Scientist, Dr. Krista Sherman, conducts an in-

# In Depth: Hurricane Dorian

Hurricane Dorian had a tremendous impact on mangroves of Abaco and Grand Bahama.

Using advanced high resolution satellite technology to map and characterize mangroves, we have improved estimates of mangrove loss and damage for both Abaco and Grand Bahama. On Grand Bahama, a total of nearly 14,000 acres of mangroves (22% of the island's mangroves) were wiped out and nearly 9,000 acres (14%) saw significant damage. On Abaco, over **10,000 acres** of mangroves (14%) **died** and an additional 5,500 acres (7%) saw significant damage. Most of this damage was in East Grand Bahama, the north coast of Grand Bahama, and parts of the Marls of

Abaco. There is **hope for recovery**, however. Three years after the storm, we are seeing **natural regrowth** of plants that survived the storm and recruitment of new seedlings in many areas. Nevertheless, there are significant areas with little to no recovery, where restoration is needed to jump-start the process. Focusing **restoration efforts** on these areas will be critical for helping mangrove systems recover before we start seeing significant ecological impacts from their loss, including loss of biodiversity, shoreline erosion, and degradation of fisheries.

TAKE ACTION: restoration efforts in Grand Bahama & Abaco

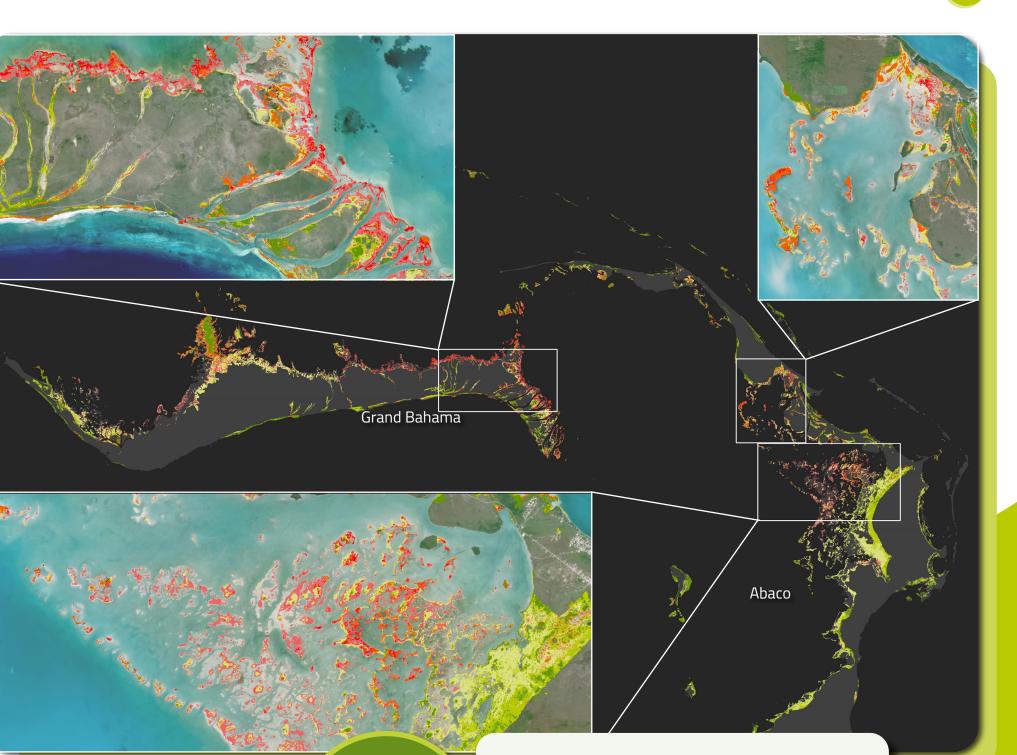
14% of Abaco's mangroves died after Hurricane Dorian, or 10,000 acres

#### Mangrove loss from Dorian

Stable mangrove Moderate damage



22% of Grand Bahama's mangroves were wiped out by Hurricane Dorian





Severe damage Mangroves destroyed

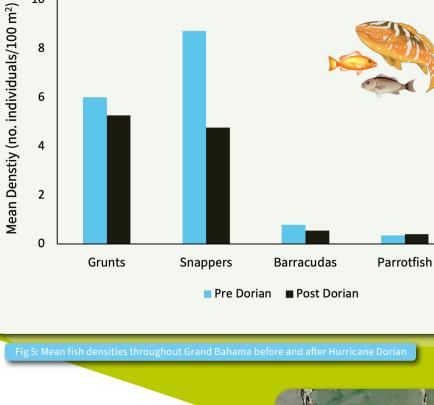
# In Depth: Dorian's fish impact

Recent mangrove loss hardly affected fish abundance, but populations are predicted to decline within 3-5 years in areas where mangroves are unable to recover.

Hurricane Dorian had a tremendous impact on the mangroves of Grand Bahama and Abaco, but the loss of living mangroves actually had minimal impact on fish populations two years after the storm. A comparison of fish populations in storm affected areas before Dorian (2013-2019) vs. after (2021) showed few significant changes. There were only a few sites where changes in fish populations occurred and these changes were inconsistent among sites. For example, one site near Thrift Harbour in East Grand Bahama showed a decrease in snappers and grunts after the storm, but a nearby site showed an increase in grunts and parrotfish and a decrease in

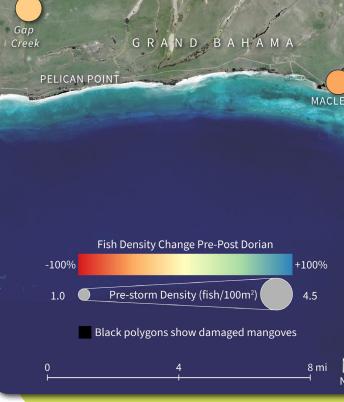
snappers and barracudas. Overall, fish populations appeared to be stable - for now.

This is likely due to the fact that the root systems that fish use for shelter remained intact after the storm in most places even though the mangrove trees had died. These dead roots have become brittle and are starting to break up. As this happens, the value of these roots as fish habitat will decrease and fish populations are likely to decline over the next 3-5 years if living mangroves do not replace deteriorating dead mangroves. Mangrove restoration is needed in many places to prevent this decline.



TAKE ACTION: Incorporate mangrove conservation needs into broader coastal zone management planning

10



Groupers



Most sites showed no significant short-term changes in fish populations before and after Hurricane Dorian



by the storm in Grand Bahama

# Little Bahama Bank

#### Perry Institute for Marine Science Today's science for tomorrow's oceans.

# In Depth: New Providence

37% of New Providence's coastal mangrove creek areas have been lost since the 1950s



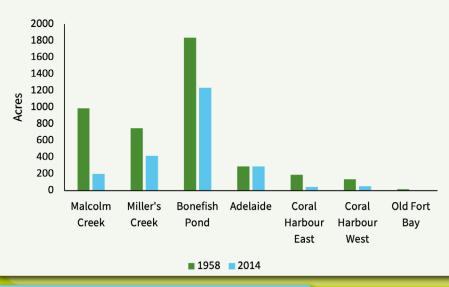
75 % of the former Malcolm Creek system was lost to development



Providence

#### A story of development

While little mangrove area has been lost recently in New Providence, many mangroves have been lost to coastal development historically. An analysis of mangrove change for New Providence was conducted by comparing historic aerial imagery collected in 1958 and 1967 with 2014 satellite images. In the 50+ years since that aerial imagery was collected, extensive development has occurred in New Providence's mangrove systems including clearing of trees, dredging and filling. This has turned some formerly productive mangrove creeks into housing developments and marinas. Developments like Seabreeze Canals, Coral Harbour and Old Fort Bay were all carved out of existing mangrove creeks. In total, approximately 37% of New Providence's coastal mangrove creek area has been lost since the 1950s. The dredged canal systems that have replaced mangrove creeks provide a fraction of the original habitat value and ecosystem services. In addition to mangrove loss, fragmentation by road building has reduced connectivity in other creek systems, deteriorating their habitat quality for fish and other marine life, and encroaching development has reduced water quality.







Old Fort Bay

NEW PROVIDENCE Adelaide Creek ler's Creek





Bonefish Pond is the largest remaining coastal creek in New Adelaide Creek remains mostly intact, but lacks protection & is threatened by encroachment



# In Depth: Restoration



In places where mangroves were catastrophically damaged by Hurricane Dorian, restoration is needed to help "jump start" the recovery process.

In areas where mangroves have been lost or the function of mangrove systems has been compromised, their value in supporting biodiversity and providing ecosystem services is often lost. Here, mangrove restoration may be an option. Mangrove restoration may take different forms depending on the cause of mangrove loss, if the environment has been altered, and the goals of the restoration. There are several examples of mangrove restoration in The Bahamas. In places like Cross Harbour, Abaco and August Creek, Grand Bahama, where old logging roads had causeways that prevented water flow in mangrove creek systems, **installing a culvert** to allow water flow or opening up sections of the causeway restored function of the mangrove system. In places where mangroves were killed by

Hurricane Dorian, however, replanting mangroves is needed to help the recovery process take hold. In places like Bonefish Pond National Park where a dredged channel altered water flow, a combination of restoring hydrology and replanting was necessary. In all cases, using the best available science to guide restoration will improve the likelihood of success for the restoration.

When replanting mangroves is needed, there are several options to choose from, including **planting** seedlings grown in nurseries, planting propagules directly or facilitating natural recruitment by **dispersing** propagules in an area. In each case, mangrove propagules (red mangroves) or seeds (white and black mangroves) are collected from healthy populations and then either grown in a nursery,

planted directly at the restoration site or dispersed at the restoration site by water or dropped by air to replenish areas difficult to access. The method used may depend on characteristics of the **restoration site** as well as the goals of restoration, budget, available resources and scale of the restoration.

#### Stakeholders should also be

**included** in each part of the mangrove restoration process, including assessment, planting and monitoring. Stakeholder input can be useful in targeting areas for ecological analyses, and social value can be used as a metric to help prioritize mangrove areas for restoration. Understanding **community perceptions** on and values of restoration efforts will be key to securing community support and driving behavior change.



Mangrove restoration has been undertaken on four islands in The Bahamas in the past decade: New Providence, Grand Bahama, Abaco and Andros



Contribute to restoration and monitoring efforts in your community

> More than 50,000 mangroves have been collectively in areas affected by Hurricane Dorian. This site (pictured) is managed by Bonefish & Tarpon Trust.



To date, PIMS has planted more than **20,0000 mangroves** for its restoration endeavors in Abaco and Grand Bahama



#### Partners:

Perry Institute for Marine Science, Bahamas National Trust, Bonefish and Tarpon Trust, The Nature Conservancy, Waterkeepers Bahamas

#### **Funders:**

U.S. Department of State (NICaR program), SPAW-RAC, The Nature Conservancy, Bahamas National Trust, Atlantis Blue Project Foundation, Disney Conservation Fund, Bacon Foundation Limited, Bahamas Protected Area Fund – A project of the Bahamas Protected Areas Fund and the Caribbean Biodiversity Fund, Global Environment Facility (GEF) Full Size Project (FSP) - "Building a Sustainable National Network of Marine Protected Areas - The Bahamas"

#### Authors:

Dahlgren C., Greene W., Sherman, K., Haines L., Callwood K, Knowles, L. (2022) Mangrove report card for The Bahamas. 2022 Edition.

Graphic Design: L. Haines

5356 Main Street, PO Box 435 Route 100, Waitsfield, VT, 05673 E-mail: info@perryinstitute.org

